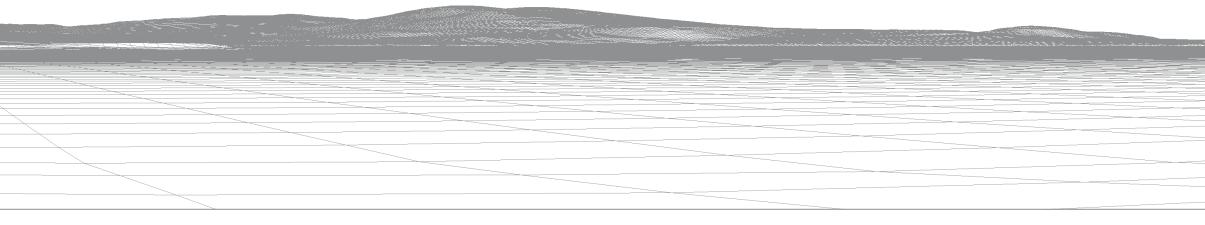

OS reference: Eye level: Direction of view:	338945 E 1014223 N 3.5m AOD 104°	Horizontal field of view: Principal distance	90° (cylindrical projection) 522 mm	
Wireline drawing				
a una constante de 1827			1	
			HOWE SHAPINSAY	
Nearest turbine:	1.72 km			
OS reference: Eye level: Direction of view:	338945 E 1014223 N 3.5m AOD 14°	Horizontal field of view: Principal distance	90° (cylindrical projection) 522 mm	
Wireline drawing				
				+ $+$ $+$ $+$
				HAMMARS HILL

1.72 km

Nearest turbine:








Figure 10.15a Damsay, St. Mary's Chapel (SM2949)

Figure 10.15b Damsay, St. Mary's Chapel (SM2949)